# The Olympic Integrated Development 1138-1150 Barrington Street

Building Construction, Renovations and Addition

Prepared by Geoff MacLean, P.Eng.

Job No. 36708

#### CONSTRUCTION MANAGEMENT PLAN

1	AUG 2023	REVISED AS PER HRM COMMENTS
0	FEB 2022	ISSUED FOR REVIEW
REVISION #	DATE	DESCRIPTION





36 Oland Crescent Bayers Lake Business Park Halifax, Nova Scotia B3S 1C6 www.sdmm.ca t: 902 455-1537 f: 902-455-8479 c: 902-789-6374 e: gmaclean@sdmm.ca



# **Revisions Summary**

Revision 1 – Secitons; 1.2, 2.1, 2.2, 2.3, 4.1, 7.7, 9.1, 9.2 & 9.3, Appendies; B, E, G, J, N, P & Q (removed)

Page | i Job No. 36708



# **Table of Contents**

Section 1: Introduction	1
1.1: Project Description and Objectives	1
1.2: Project Contact Information	2
Section 2: Project Schedule and Logistics	2
2.1: Schedule	2
2.2: Key Dates	2
2.3: Hours of Work	3
Section 3 – Relevant Regulations & Guidelines	3
3.1: Occupational Health & Safety Regulations	3
3.2: Municipal Regulations & Guidelines	3
Section 4: Vehicle Management	4
4.1: Vehicular Traffic Control	4
4.2: Haul Route and Staging Areas	4
4.3: Vehicular Traffic Notifications	4
4.4: Emergency Vehicles	4
4.5: Parking	4
4.6: Bus Stops	4
4.7: Hazard Assessment	4
Section 5: Pedestrian Management	5
5.1: Pedestrian Protection	5
5.2: Pedestrian Safety	5
5.3: Pedestrian Traffic Notifications	5
5.4: Visually Impaired Persons	5
5.5: Accessibility	5
5.6: Hazard Assessment	5
5.7: Pedestrian Management Plans Rendering (PMPR) Signage	6
5.8: Pedestrian Detour Wayfinding Signage	6
Section 6: Encroachments & Disruptions	
6.1: Demolition	6
6.2: Site Excavation	6



6.3: Site Services Connection	6
6.4: Construction Management Plan Element Inspection and Maintenance	7
6.5: Changes to the Construction Management Plan	7
Section 7: Environmental Factors	7
7.1: Damage to HRM Infrastructure	7
7.2: Protection of Trees	7
7.3: Line Painting and Temporary Crosswalks	8
7.4: Street and Right-of-Way Cleaning	8
7.5: Protection from Inclement Weather	8
7.6: Storm Water Management	8
7.7: Noise, Dust and Emission Control	8
7.8: Rodent Control	8
Section 8: Site Protection & Hoarding	9
8.1: Barriers & Fences	9
8.2: Snow removal	10
8.3: Gate Access and Egress	10
8.4: Hoarding Aesthetics	10
8.5: Sight Lines	10
8.6: Project Information and Contacts	10
Section 9: Lifting, Hoisting, and Crane Operations	10
9.1: Crane Use Overview	10
9.2: Transport Canada and Nav Canada Regulations	11
9.3: Aerodromes	11
Section 10: On-Site Safety and Security	11
10.1: Site Safety and Security Overview	11
10.2: Material Handling: Loading, Unloading, Delivery and Storage	11
10.3: Emergency Access & Egress	11
10.4: Security Site Lighting	11
10.5: Smoking Areas	11
10.6: Fire Suppression Systems	12
Section 11: Pre-Construction Consultation & Meeting	12
11.1: Pre-CMP Community Consultation	12



11.2: Project Information and Contacts	12
11.3: Preconstruction Meeting	12
11.4: Construction Notification	12
Section 12: Summary	13
Appendix A – Encroachment Plan	A
Appendix B – Traffic Control Plans TCP	В
Appendix C – Haul Route Plan	C
Appendix D – Pedestrian Management Plan (PMP)	D
Appendix E – Barrier, Fence & Gates Information	E
Appendix F – Hoarding Information	F
Appendix G – Project Information Board	G
Appendix H – Project Safety Signage	Н
Appendix I – Project Signage Specifications	1
Appendix J – Sample Traffic Notification Letter	J
Appendix K – Vehicular and Pedestrian Hazard Assessment	K
Appendix L – Community Consultation Records	L
Appendix M – HRM Tree Detail	M
Appendix N – Rodent Control Plan	N
Appendix O – CMP's TCP & PMP Inspection Records	O
Annendiy P Concrete Delivery Schematic	D



Prepared by

G.K. MacLean, P. Eng.

In consultation with the developer, contractor, traffic control company and HRM.



#### **Section 1: Introduction**

#### 1.1: Project Description and Objectives

George's Investments Ltd. is proposing to redevelop of their existing building and land located on the corner of Barrington and Kent Street, Halifax. The consolidated lot houses one Heritage building (civic 1138-1140) and formerly housed an additional three buildings, that were previously demolished (civic 1144, 1146-1148 and 1150). In preparation for this development the rear portion of the existing building, former addition, will be demolished. The planned development will include a two-story rear building addition, rehabilitating their existing heritage house with two residential units, and a new 47-unit 8 level residential building with ground floor commercial space fronting on Barrington Street and 1 level of underground parking with garage accessed from Barrington Street. This CMP has been prepared to address demolition, excavation, services and building construction.

Where the planned building addition is set at the street line and the new residential building is planned to have 1 level of underground parking, deep excavations (+/- 10ft) are required for the project, for public safety during construction activities they are proposing to hoard off the sidewalk on both streets and the parking lane on Barrington Street directly in front of the project for a truck layby. This encroachment area will be wide enough to accommodate deliveries, a material laydown area and additional room for workers. This encroachment will temporarily relocate pedestrian traffic to the opposite side of the street while maintaining two-way vehicular traffic on both streets. Only during service work do we anticipate short term temporary lane closures. During concrete deliveries, it is anticipated that on street parking from the intersection of Barrington to the front of civic 5215 & 5217 Kent Street will be temporarily closed with temporary pylons and construction barrels to allow room for concrete delivery trucks to park along Kent Street in front of the gated access where a concrete pump truck will be stationed on private property and within the hoarded area during concrete operations.

The development borders residential properties along it's northern and western property lines, opposite Kent Street is a commercial property that houses M Reputation Driving School and Eastern Canada Pet Shipping and across Barrington a commercial property that houses the Atlantic Superstore and Mobil gas station. All neighbouring properties will remain undisturbed throughout construction and all neighbours will be notified and updated on construction ahead of time.

This CMP document is intended to be an evolving document to help guide the project team to mitigate impacts to the adjacent community before they arise and to address unforeseen issues. SDMM, together with the developer, contractor, and traffic control company, have prepared this Construction Management Plan (CMP) following HRM's CMP (2020) guidelines and administrative order (2018-005-ADM) in an effort to reduce potential negative impacts on the surrounding community, due to construction activities for this project.

The most up-to-date version of this document will be kept on-site at all times during construction. Should ownership or contracting services change throughout the course of this project, HRM will be notified immediately, and new parties will be required to comply with the approved CMP in writing.

Page | 1 Job No. 36708



#### 1.2: Project Contact Information

The project team for the proposed development consists of:

Role	Name	Contact	Address	Phone
Owner	George's Investments Limited	Kosta Karmas	81 Parkland Drive, Suite A14 Halifax, NS B3S 1H7	(902) 830-5423 24 Hour Emergency Contact
Site Contractor	TBC Excavating	Trevor Slaunwhite	52 Tremont, Halifax, NS B3M 1X9	(902) 471-0998
Traffic Control Company	Frontline Traffic Services	Phil Pruneau	6 Belmont Avenue, P.O. Box 89 Eastern Passage, NS B3G 1M7	(902) 818-5548
Rodent Control Company	Rentokil Pest Control		51 Duke Street, Bedford, NS B4A2Z2	(902) 835-2304

# **Section 2: Project Schedule and Logistics**

The following is a brief summary of anticipated major project milestones broken down by phase:

#### 2.1: Schedule

Project Phase	Start Date		End Date	Time Period
Rodent Control Program	Feb 15, 2022	-	May 15, 2022	3 months
Demolition	April 4, 2022	-	April 8, 2022	1 week
Site Excavation	Aug 15, 2023	-	Sept 15 2023	1 Month
Substructure	Sept 1, 2023	-	Oct 1, 2023	1 Months
Superstructure	Nov 1, 2023	-	Oct 31, 2024	12 Months
Service Abandonments	Sept 2023	-	Sept 2023	1 weekend
Service installs	Sept 2023	-	Sept 2023	3 weekends
HRM Right of Way Flat Works	Oct 1, 2024	-	Oct 31, 2024	1 month
Site Flat Works	Nov 1, 2024	-	Nov 30, 2024	1 month

#### 2.2: Key Dates

Take-over encroachment – install fence

Sidewalk closure (Barrington & Kent Streets)

Parking lane closure (Barrington Street)

Finish encroachment

Duration of encroachment

• Temporary lane closures:

o Barrington Street Service abandonment

o Barrington Street Sewer service install

Barrington Street Sewer service install

Barrington Street Water service install

Aug 15, 2023

December 1, 2024

14 months

September 2, 3, 2023 (weekends only)

September 9, 10, 2023 (weekends only)

September 16, 17, 2023 (weekends only)

September 23, 24, 2023 (weekends only)

The encroachment areas are shown in the appendix for reference.

Page | 2 Job No. 36708



#### 2.3: Hours of Work

Work will generally take place during normal working hours as outlined in HRM's Noise By-Law and Traffic Control Manual Supplement; these are noted below.

Monday to Friday: 7:00 a.m. – 9:30 p.m.
 Saturdays: 8:00 a.m. – 7:00 p.m.
 Sundays & Statutory Holidays: 9:00 a.m. – 7:00 p.m.

Servicing Work:
 Noted Above

Although work is not expected to be required outside of the times listed above, if, for any reason, work is anticipated to be required outside of these hours, the contractor will apply to HRM for approval 5 business days (minimum) in advance of such work and obtain approval prior to proceeding. It is noted that HRM's Noise By-Law cannot be altered without HRM council approval; work must adhere to the Noise By-Law. Note that construction noise exemptions may be granted where construction noise is planned to take place during prohibited hours of the N-200 By-law. The developer to apply for this separately under the Construction Noise Exemption process.

# Section 3 – Relevant Regulations & Guidelines

#### 3.1: Occupational Health & Safety Regulations

This CMP shall be utilized in agreement with all applicable Provincial and Federal Occupational Health and Safety Regulations. At a minimum, construction activities must at all times meet the standards of:

- a) National Building Code of Canada, as adopted and modified under the Building Code Act and the Nova Scotia Building Code Regulations made under that Act;
- b) Nova Scotia Occupational Health and Safety Act, and the Nova Scotia Occupational Safety General Regulations made under that Act;
- The Transportation Association of Canada (TAC)'s Manual of Uniform Traffic Control Devices for Canada (MUTCDC);
   and
- d) Nova Scotia Temporary Workplace Traffic Control Manual (NSTCM).

#### 3.2: Municipal Regulations & Guidelines

In addition to the Provincial and Federal standards referenced in Section 3.1, this CMP shall be utilized in agreement with and meet, at a minimum, the standards of all relevant municipal by-laws including, but not limited to, the following:

- a) HRM Design Guidelines;
- b) HRM Standard Details;
- c) S-300 Streets;
- d) E-200 Encroachments;
- e) B-201 Building;
- f) N-200 Noise;
- g) T-600 Trees;
- h) S-900 Controlled Access Streets;
- i) T-400 Truck Routes;
- j) W-101 Discharge into Public Sewers;
- k) B-600 Blasting;
- HRM TCM Supplement;
- m) G-200 Grade Alteration and Stormwater management;
- n) Admin Order 2018-005-ADM regarding encroachments; and
- o) Admin Order 2020-010-OP regarding stormwater management standards for development activities.



## **Section 4: Vehicle Management**

Prior to any construction activity, all temporary workplace traffic control devices and signage will be in place as per the Nova Scotia Temporary Workplace Traffic Control Manual (latest edition). The traffic control company will install the signage and ensure that they are maintained throughout the project. This project's Traffic Control Plans (TCPs) are listed in the Appendix.

#### 4.1: Vehicular Traffic Control

A Traffic Control Plan (TCP) has been prepared by the traffic control company and is provided in the Appendix.

Throughout all phases of construction two-way vehicular traffic will be maintained on Kent and Barrington Streets. Only during service work do we anticipate short term temporary lane closures being required. Please refer to the appendices for required encroachment plan and traffic control plans.

#### 4.2: Haul Route and Staging Areas

The truck Haul Route Plan has been prepared by the traffic control company and is provided in the appendix.

The selected route is intended to minimize traffic congestion and maximize pedestrian safety. During all construction phases vehicles will enter and exit the site at the gate location(s) which will be clearly marked for function. During excavation stages concrete deliveries shall be contained within the owner's private property at the rear of civic 1138-1140 Barrington off Kent Street, once the existing building addition is demolished, while material deliveries are planned to be contained within the Barrington encroachment area. We anticipate deliveries entering the north gate and existing the south gate with traffic flow. Refer to appendix for concrete delivery schematic.

#### 4.3: Vehicular Traffic Notifications

Should any traffic disruptions be required, notifications will be distributed to properties in the impacted area a minimum of five (5) days in advance of vehicular traffic closures. Refer to sample notification letter in the appendix.

#### 4.4: Emergency Vehicles

In the event of unforeseen emergency situations, the site will remain accessible to emergency vehicles at all times.

#### 4.5: Parking

On street parking is permitted along Kent and Barrington Streets fronting the project site. During construction activities the encroachment will close the un-metered on street parking lane fronting the project on Barrington and temporary close four (4) un-metered on street parking spaces periodically on Kent from the intersection of Barrington Street to the front of civic 5215 & 5217 during scheduled concrete deliveries. To minimize parking requirements in adjacent neighbourhoods, site workers will utilize private property and workers will be encouraged to carpool or rely on public transit.

#### 4.6: Bus Stops

There is a bus stop directly adjacent to the project site on Barrington Street while Kent Street is not a bus route. The bus stop may need to be temporally relocated along Barrington Street in consolation with HRM Transit. Bus service traveling along Barrington Street will not be affected by this project.

#### 4.7: Hazard Assessment

A vehicular and pedestrian hazard assessment is provided in the appendix. Any additional site hazards identified or encountered after work has commenced will be added to this list. All personnel on-site will be required to review this list and encouraged to identify additional potential hazards and hazard mitigation methods.

Page | 4 Job No. 36708



## **Section 5: Pedestrian Management**

A Pedestrian Management Plan (PMP) has been prepared by the traffic control company and is provided in the appendix.

Throughout all phases of construction, the project will close the sidewalks on Kent and Barrington Pedestrians will be encouraged to use the opposite site of the street for access. This is to ensure the limits of excavation, deliveries and construction overhead are kept a safe distance from pedestrians.

#### 5.1: Pedestrian Protection

Pedestrians will be protected by physically distancing them from the project. F-type concrete barriers with rigid fencing mounted above and Chain link fence anchored to sidewalk panels will delineate the project during the construction activities. Rigid fencing will be covered with opaque covering to block view of the site. Refer to the appendix for examples of the fencing and barriers.

#### 5.2: Pedestrian Safety

Pedestrian safety will be maintained by implementing appropriate signage as shown on the PMP. All navigation and safety signage indicating alternative sidewalks and potential hazards will be inspected and maintained regularly.

#### 5.3: Pedestrian Traffic Notifications

Notifications will be distributed to properties in the impacted area a minimum of five (5) days in advance of pedestrian traffic impacts. A sample traffic notification letter can be found in the appendix. HRM must be notified prior to issuing the notification to neighbours.

#### **5.4: Visually Impaired Persons**

In keeping with CNIB requirements and as outlined on their 'Clearing Our Path' website; various items will be incorporated into the pedestrian management signage and barriers. Such as, high visibility contrasting colours with appropriate font types (mix of upper and lower-case lettering), font sizes (between 16mm to 51mm) and sign colours (orange background with black lettering or white background with black lettering).

The contractor will use bright orange sawhorse barricades complete with bold-font signage to identify sidewalk termination points. Sawhorse barriers will incorporate lower cross members, painted and marked consistent with the rest of the sawhorse, these added cross members will be placed near the ground to aid visually impaired persons using a cane. Reflective tape will also be placed on the ends of fencing, hoarding, sawhorse barricades, and concrete barriers to help delineate pedestrian routes and disruptions. Signage and tape colours will vary but will comply with the colour/brightness contrast as outlined by the CNIB website; examples are black/white, orange/black or dark red/white combinations.

#### 5.5: Accessibility

High visibility signage will be used to assist pedestrians to easily navigate around all project related blocked sidewalks.

#### 5.6: Hazard Assessment

A vehicular and pedestrian hazard assessment is provided in the appendix. Any additional site hazards identified or encountered after work has commenced will be added to this list. All personnel on-site will be required to review this list and encouraged to identify additional potential hazards and hazard mitigation methods.

Page | 5 Job No. 36708



#### 5.7: Pedestrian Management Plans Rendering (PMPR) Signage

The need for a rendered map displayed for pedestrians showing the detoured pedestrian routes are not anticipated for this project.

#### 5.8: Pedestrian Detour Wayfinding Signage

The need for pedestrian wayfinding signage directing pedestrians to adjacent businesses is not anticipated for this project given the location.

## **Section 6: Encroachments & Disruptions**

During construction, we are proposing the project encroachment area will incorporate the public sidewalk on Kent, and the public sidewalk including the on-street parking lane on Barrington. This will move pedestrians to the opposite side of both streets. These encroachments are to keep the public away from the excavation zone of influence as well as provide additional room for site workers and deliveries within the encroachment area. It is noted, that during scheduled concrete deliveries at the gate access off Kent Street, on street parking will temporarily close periodically from the intersection of Barrington Street to the front of civic 5215-5217.

The encroachment on Barrington Street is planned to be delineated by interlocking F-type concrete barriers complete with rigid fencing with opaque coverings and chain link fencing with opaque covering positioned along the front edge of sidewalk on Kent Street.

Throughout the project, fencing will be positioned to not obstruct vehicle sight lines. In areas adjacent to the site gates open mesh chain link fence on top of the site barriers to not obstruct sight lines.

Should any utility or traffic disruptions be required, the contractor will first apply to HRM for approval, a minimum of five (5) business days in advance of such work and will then notify neighbours of these disruptions in a timely fashion.

#### 6.1: Demolition

The rear portion of the existing building at civic 1138-1140 Barrington Street will be demolished to make room for the new larger addition prior to substructure construction of the new proposed 8 story residential building.

#### 6.2: Site Excavation

This includes deep excavation and removal of common site material. The development is planned to have one level of underground parking below grade on Barrington Street. If bedrock is found, these excavation slopes could be lessened, and the contractor will need to apply for a blasting permit and adhere to the HRM blasting by-law and conditions of the blasting permit. Alternatively, if a blasting permit can not be obtained the site's bedrock will be broken by a series of rock breakers to reach footing elevation.

#### 6.3: Site Services Connection

This includes installation of new water and sewer laterals to their respective mains as well as decommissioning existing laterals which will be abandoned. The service installs will require modifications to the encroachment with temporary workplace signage incorporated (refer to the Service Installation Traffic Control Plans (TCP) in the appendix). HRM requires that this service work be limited to weekends only to minimize traffic disruptions. The target dates for this work are provided in the "Key Dates" section above with time of installations adhering to the Noise By-Laws noted above. The intent will be to complete this servicing work and reinstate the street as quickly as possible in order to minimize disruptions to the public.

Page | 6 Job No. 36708



Before scheduling site services connections, the contractor will notify all neighbouring properties, of the intended timeline for this work. A sample notification letter is included in the appendix.

The contractor intends to reinstate the street cut during the season of work. It is noted that street cuts cannot be left gravel or open. HRM reinstatement specifications must be met, and the travel way must be hard surfaced prior to reopening to the public. Asphalt, concrete curb and sidewalk reinstatement must be completed within 72 hours of disturbance and will be considered temporary if reinstated after October 31<sup>st</sup> or prior to May 1 in which case permanent reinstatement will be completed by June 15.

#### 6.4: Construction Management Plan Element Inspection and Maintenance

Construction management plan elements will be inspected daily to ensure continued adherence to this CMP. Any deficiencies identified will be reinstated immediately. A CMP's TCP & PMP inspection report summary will be completed for the project, including information on what maintenance activities were conducted. This report must be kept on site at all times and be available to HRM upon request.

#### 6.5: Changes to the Construction Management Plan

All departures from the CMP regardless of the significance must be submitted to the Municipality 10 days in advance for review and approval. Any required changes or modifications to the approved CMP will be submitted to HRM for review and approval prior to implementation.

#### Section 7: Environmental Factors

#### 7.1: Damage to HRM Infrastructure

Existing HRM infrastructure will be reinstated within the encroachment area and/or be completely replaced. It is anticipated that sidewalks across the street will not be impacted by excavation or other construction activities. However, while efforts will be made to avoid damage, it is anticipated that additional portions of existing curbs, gutters, and sidewalks may become damaged during the construction process which would require repairs or replacement. Pending HRM's review prior to and after construction and subject to damage due to construction activities, the developer acknowledges that items may require to be fully replaced rather than repaired. The developer also acknowledges that any costs incurred to repair or replace this public infrastructure are the responsibility of the owner. For reinstatement timeline requirements, it is noted that asphalt, concrete curb and sidewalk reinstatement must be completed within 72 hours of disturbance and will be considered temporary if reinstated after October 31st or prior to May 1 in which case permanent reinstatement will be completed by June 15 of the following construction season.

#### 7.2: Protection of Trees

There is one (1) HRM street tree within the public right-of-way directly in front of the project along Kent Street. This adjacent street tree is to be protected during construction in accordance with the HRM Tree Bylaw (T-600). Refer to HRM tree protection detail and the noted limits on the encroachment plan sound in the appendix. It is noted that HRM street trees shall not be touched prior to approval and/or compensation agreements between the developer and HRM Urban Forestry are in place.

We are proposing to remove one (1) private tree located in the rear yard of Civic 1138-1140 Barrington Street off Kent Street.

Page | 7 Job No. 36708



#### 7.3: Line Painting and Temporary Crosswalks

Temporary line painting such as altered centreline or temporary crosswalk are not anticipated for this project.

#### 7.4: Street and Right-of-Way Cleaning

The portion of public street adjacent to the project will be cleaned daily of any debris from trucks and silt, dirt, or rock that migrates beyond the encroachments. A sweeper truck will be utilized as required. Rock pads will be installed and maintained at all site entrances behind the curb line to knock dirt free from truck tires with aim to reduce off tracking of site soils.

Where the developer plans to utilize the street lane for their encroachment the developer is responsible to clear snow from the street side of these jersey barriers.

#### 7.5: Protection from Inclement Weather

To protect the public from construction debris during inclement weather, the project site will be enclosed by fencing complete with dust control covering, the site will be regularly reviewed and cleaned, with loose items secured when not in use.

#### 7.6: Storm Water Management

During construction, nearby catch basins may be fitted with filter fabric to prevent debris from entering the storm system. Stormwater collected inside the project site will be directed to temporary stormwater settling ponds situated within the building footprint to allow clean water to be pumped into the existing public sewer systems in accordance with HW regulations and HRM By-law W-101 complete with appropriate fees to Halifax Water (HW). Sediment ponds may be shifted and positioned as desired by the site contractor during mass excavation however will generally be placed in localized low points within the building excavation.

#### 7.7: Noise, Dust and Emission Control

The contractor will at all times adhere to the HRM Noise Bylaw (N-200) unless approved under HRM exemption process. No work will take place on the project site outside those hours identified in section 2 of this report, unless HRM grants an exception.

Dust mitigation for this project will be achieved using rock pads for trucks exiting the site. A water truck and sweeper truck will also be utilized to help prevent dust from becoming airborne and, when required, calcium may need to be used to mitigate dust migration. Additionally, mesh on the inside of the fencing will help to contain any airborne dust inside the site.

Breaking of rock may occur and rock faces cleared to form a wall. Mesh will be used on the inside of all construction fencing to mitigate dust control.

All construction vehicles will be required to use the loading area for parking and idling to keep exhaust emissions within the construction zone. Vehicles will be staged so that idling will not occur for more than 3 minutes at a time.

As indicated above, all work shall be completed in accordance with the HRM Noise By-Law.

#### 7.8: Rodent Control

Rodent movement increases during construction activities. The owner has engaged a rodent control company, to utilize the established Rodent Control Plan (RCP) to help mitigate rodent movement prior to and during site excavation and building construction. The RCP applies to all project phases with the goal of preventing movement of

Page | 8 Job No. 36708



rodents off-site. The RCP will consist of a baiting and monitoring program. Bait stations (traps) will be placed as outlined in the NPMA Pest Management Standards for Food Processing & Handling Facilities.

The RCP was engaged two weeks prior to the commencement of building excavation to help to lower the number of active rodents in the project area. Bait stations positioned along existing buildings and fence lines prior to excavation. Bait stations positioned along the edges of the project and secured in place using wooden stakes (for open sodded and dirt locations), weighted patio stones (behind walls and on paved areas), and zip-ties (fixed to fences) as per typical industry standards.

Refer to the appendix for a copy of the Rodent Control Plan.

## **Section 8: Site Protection & Hoarding**

#### 8.1: Barriers & Fences

The encroachment will be delineated with a mix depending on the street and proximity to street trees. Along Barrington Street Interlocking F-type concrete jersey barriers complete with rigid fencing secured to the jersey barrier with a total height (concrete barrier and fencing structure) being 1.8m or 6ft as per the noted administrative order. Along Kent Street chain link fencing will be secured to the front edge of sidewalk. This chain link fencing along both Barrington and Kent will be covered with an opaque dust control mesh of high quality which will extend a minimum 3m from the public right-of-way. This screening is described in the appendix and will block passersby or tourists view of the construction site. Throughout the project, fencing will be situated to not obstruct vehicle sight lines.

In addition to the chain link fencing on Kent, orange snow fencing delineating the existing tree lawns surrounding the street tree will be installed as per HRM detail.

Along the private sidelines where traffic is present, the hoarding will be delineated by a combination of interlocking concrete jersey barriers complete with rigid fencing secured atop the barriers, total height of concrete barrier and fencing structure will be 1.5m (5ft) tall. Where traffic is not anticipated rigid 1.5m (5ft) tall fencing or existing fencing where it is at least 1.5m tall will be used to secure the site. All fencing will have opaque dust control mesh and must be anchored down to prevent unintentional movement or overturning due to snow or wind loads.

The F-type barriers, fencing and tree protection defining the encroachment will adhere to the Encroachment Plan which is to scale includes dimensions and can be found in the appendix. These areas can be measured for the administering of applicable fees. Encroachment areas and fees will be based on the areas within the public right-of-way enclosed by the barriers and fencing.

Installation of F-Type concrete barriers, fencing and covering will take place during regular working hours as noted above. This work will be scheduled by the contractor after the HRM's pre-construction meeting has been held. HRM will coordinate this pre-construction meeting; the developer, contractor and traffic control company will attend this site meeting. During the process of erecting and tearing down the traffic barriers, fencing and opaque covering defining the encroachment, traffic control elements will be implemented as per the Traffic Control Plan(s) in the appendix. All work and any traffic interruptions will be coordinated by the contractor who will notify HRM a minimum of 5 business days before work is scheduled to begin.

It is noted that surplus fencing must be stored and installed from private property when relocated for deliveries and be routinely re-established to keep the site secure. Surplus fencing cannot be stored within HRM's right-of-way.

Page | 9 Job No. 36708



#### 8.2: Snow removal

The developer will be responsible to remove snow and ice as required to ensure that emergency access is maintain to the project site, this includes fire hydrants. The contractor will not dump snow or ice onto adjacent property and will truck snow off site as required to prevent the unsafe build-up of snow piles.

The contractor will clear snow from outside the jersey barriers to keep the edge of the vehicle travel lane clear of snow and ice build up.

#### 8.3: Gate Access and Egress

The site will be accessible through gates. These gates are the only locations that will receive equipment/materials during construction, gates will remain closed and will be locked at all times after work hours. In cases of emergencies, on-site workers will exit the project site through these gates. These gates will remain unlocked at all times when workers are on site in case of emergency allowing unrestricted emergency response units access to the site.

Construction access gates are planned to be stationed off Kent and Barrington Streets to facilitate deliveries. Gates are to swing into site, remain closed when not in use and locked after hours.

Any existing fire hydrants located adjacent to the site will remain protected from construction activities. These fire hydrants, along with the existing department connections (Siamese connections) will be accessible to firefighters throughout all phases of the project. Adjacent existing hydrants and fire department connections are not anticipated to be affected by construction.

#### 8.4: Hoarding Aesthetics

The site hoarding will resemble that shown in the appendix; encroachment fee reductions are not anticipated.

#### 8.5: Sight Lines

Rigid fencing and signage will be installed as per the CMP drawings such that vehicle sight lines are maintained around corners, particularly at driveway access points and existing intersections.

#### **8.6: Project Information and Contacts**

To encourage communication between the project team and the public, contact information will be provided on Project Information Boards; these will be posted prominently around the project site on the fencing; refer to the appendix for a copy of the Project Information Board and the Encroachment Plan for the planned locations. Refer to the signage specification within the appendix describing the required size, materials, mounting hardware, etc. of these signs.

# **Section 9: Lifting, Hoisting, and Crane Operations**

#### 9.1: Crane Use Overview

A tower crane is not anticipated for this project. Zoom boom, telehandlers, boom trucks and/or mobile crane trucks will be brought to site to accommodate lifting and hosting materials to upper levels. Concrete trucks will be stationed within private property and parked along Kent Street in front of the gate access during concrete operations. (See concrete delivery schematic within the appendix). Material delivery trucks will be stationed within owners' private property and will be operated under the direct supervision of a licensed crane operator.

If lifting operations are required over the public realm, this area will be closed to access. In all cases of lifting, extreme care will be used to ensure public and worker safety.

Page | 10 Job No. 36708



#### 9.2: Transport Canada and Nav Canada Regulations

We do not anticipate the use of a cranes for this phase of the project.

#### 9.3: Aerodromes

We do not anticipate the use of a cranes for this phase of the project.

## Section 10: On-Site Safety and Security

#### 10.1: Site Safety and Security Overview

The contractor will adhere to all Occupational Health & Safety requirements throughout the completion of this project. At a minimum, the following safety protocols will be utilized to further enhance site safety and security:

- a) All workers will be required to have proof of up-to-date safety training;
- a) Personal protective equipment (PPE) will be required for all personnel on site;
- b) Adequate signage will be placed outside the hoarding, which will warn of hazards that may exist;
- c) Gates will be locked and the perimeter fencing secured to provide security against public access during off work hours and will be monitored during operation;
- d) Hoarding will clearly state "No Trespassing Construction Personnel Only" & PPE requirements will be clearly identified (e.g., "Hard Hats and Safety Footwear Must Be Worn Beyond This Point");
- e) Regular safety inspections will be conducted to ensure suitability of hoarding and other safety devices;
- f) Emergency contact information to be prominently posted as per the Project Information Board.

#### 10.2: Material Handling: Loading, Unloading, Delivery and Storage

The contractor will adhere to the procedures stipulated in the Haul Route Plan for delivery of materials. Delivery vehicles will use the designated gates for entry and exit. Timing of deliveries will be coordinated to have the least possible negative impact on regular traffic. The staging and delivery area will be coordinated by the delivery companies and site personnel, trucks will primarily be housed within hoarded areas on Kent and Barrington Streets, except during concrete operations where concrete delivery trucks will park along Kent Street in front of the gate access of the encroachment area.

#### 10.3: Emergency Access & Egress

The site will be accessible through gates to facilitate construction vehicle access. In cases of emergencies, on-site workers will exit the project site through these gates. These gates will remain closed but unlocked at all times when workers are on site in case of emergency allowing unrestricted emergency response units access to the site. Gates will be locked and secured afterhours to provide security against public access during off work hour. Emergency contact information will be posted on project information boards surrounding the site, refer to the CMP plan for details.

Gates are to remain closed at all times unless being used for deliveries to maintain a controlled access site preventing access by the general public to the construction site.

#### 10.4: Security Site Lighting

Security site lighting is not anticipated for this project.

#### 10.5: Smoking Areas

On site smoking areas will not be provided as this will be a smoke-free site.

Page | 11 Job No. 36708



#### **10.6: Fire Suppression Systems**

There is an existing fire hydrant on Barrington Street that will remain outside the project encroachment area and will be protected from construction activities. These fire hydrants, along with any existing fire department connections (Siamese connections) will be accessible to firefighters throughout all phases of the project.

There are no proposed fire department connections at this stage of the project. These are not available for fire department use until after the water supply lines have been installed, tested and commissioned by the water commission, similar with the fire suppression system. This system will not be active until after the building is near complete and the encroachment fencing has been removed.

### **Section 11: Pre-Construction Consultation & Meeting**

#### 11.1: Pre-CMP Community Consultation

Due to the current pandemic, the developer will forego the community consultation meeting. A construction notification letter will be delivered to the properties neighbouring the construction site as well as HRM staff, notifying them of the expected work with contact information for questions and feedback. As part of this notification the surrounding community and businesses will be offered to sign up for a monthly construction project notification from the development. It is understood, HRM requires a confirmation letter from the applicant confirming delivery of notification letters to affected residents. A map indicating these properties has been included in the appendix.

#### 11.2: Project Information and Contacts

To encourage communication between the project team and the public, contact information will be provided on Project Information Boards; these will be posted prominently around the project site on the fencing; refer to the appendix for a copy of the Project Information Board and the CMP Plan for the planned locations. Information on signage size and materials is outlined in the appendix.

#### 11.3: Preconstruction Meeting

Prior to construction the developer, contractor and traffic control company will attend a pre-construction meeting with HRM staff to review the CMP document on site. HRM's engineering technician will confirm the date and time of this meeting; and may wise to waive the requirement.

#### 11.4: Construction Notification

Approximately five (5) business days prior to the encroachment, an additional notification will be circulated to the neighbouring properties, notifying them that work is starting on site.

Page | 12 Job No. 36708



## **Section 12: Summary**

This construction management plan was prepared with the goal to minimize negative impacts to the community, pedestrians, and traffic throughout the scope of this project. This plan will be used as a minimum standard and any further safety protection required or methods to provide a more positive environment will be used throughout construction work as necessary.

Should you have any questions or comments related to this document, please contact SDMM. For all construction-related inquiries, please contact the developer, contractor, or traffic control service provider.

Regards,

Servant, Dunbrack, McKenzie & MacDonald Ltd.

Geoff MacLean, P.Eng.

Project Engineer

Z:\SDMM\36000-36999\36700\36708\CMP\Rev1\1138-1150 Barrington Street - CMP (Rev1) - 36708.docx

Page | 13 Job No. 36708



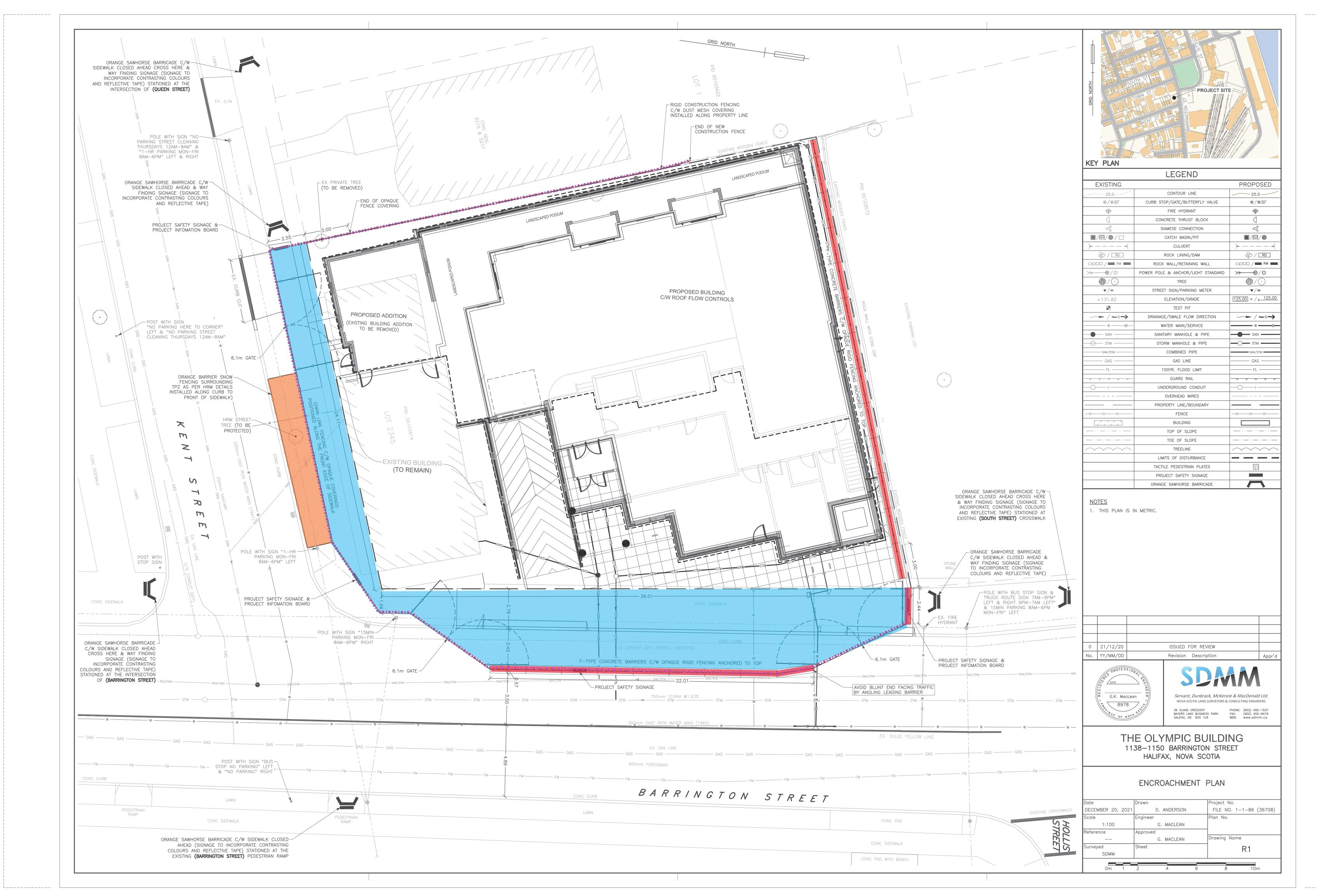
# **APPENDIX**

Page | 14 Job No. 36708



# Appendix A – Encroachment Plan

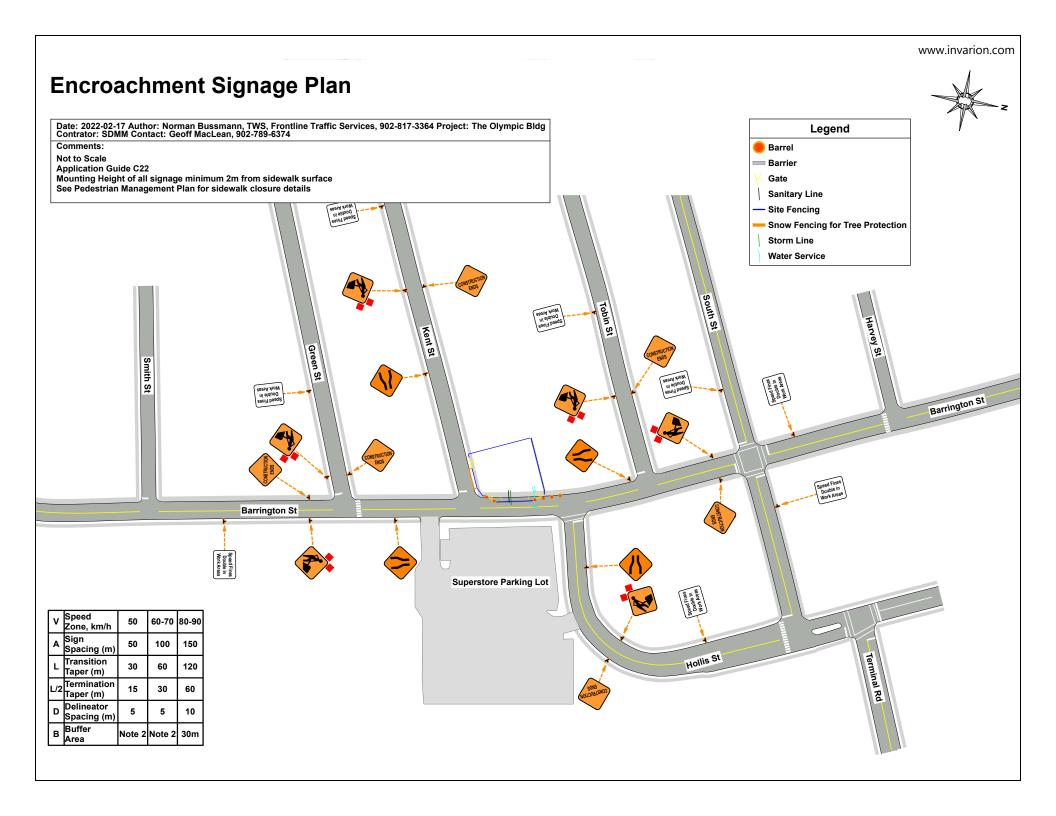
Page | A Job No. 36708

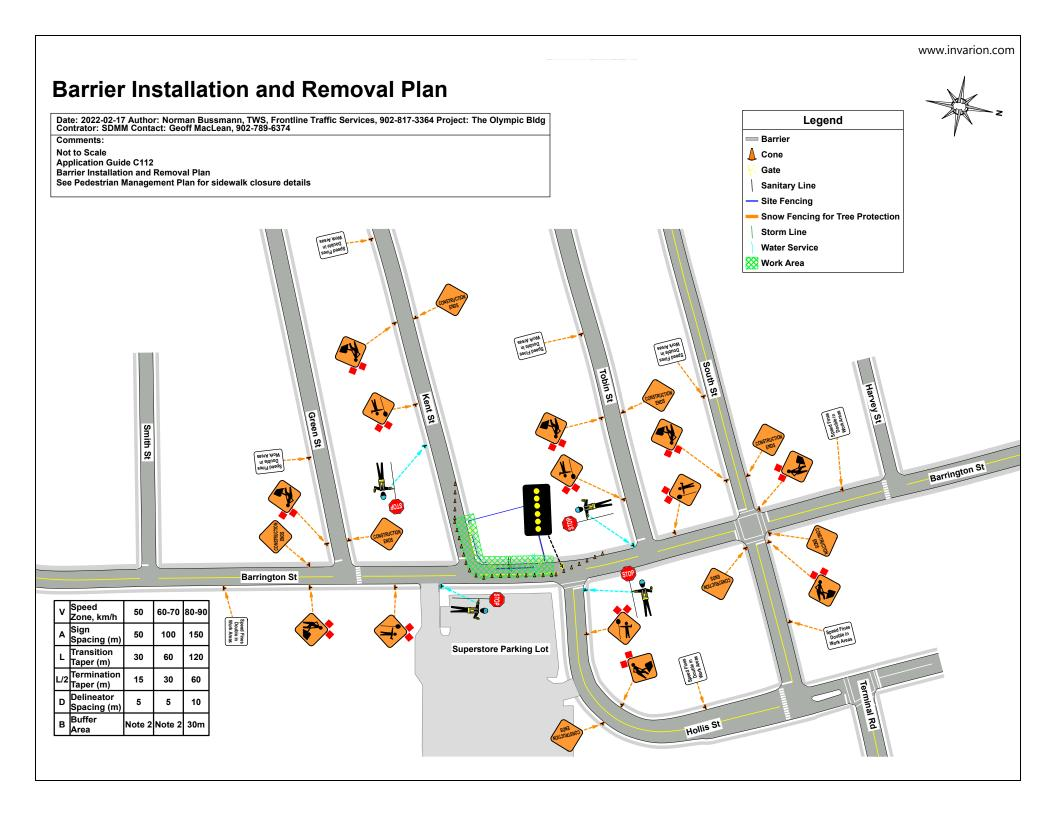


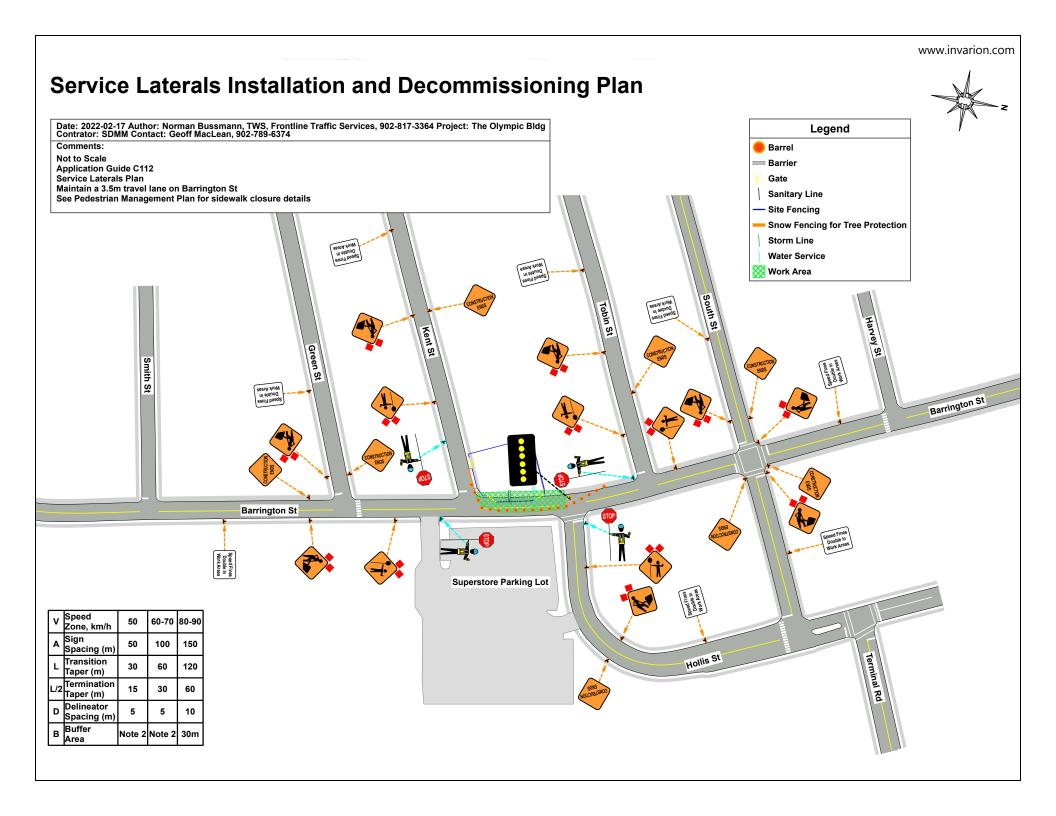


# Appendix B – Traffic Control Plans TCP

Page | B Job No. 36708









# Appendix C – Haul Route Plan

Page | C Job No. 36708

Legend

Haul Route Inbound

**Haul Route Outbound** 

Barrel

Barrier

Gate

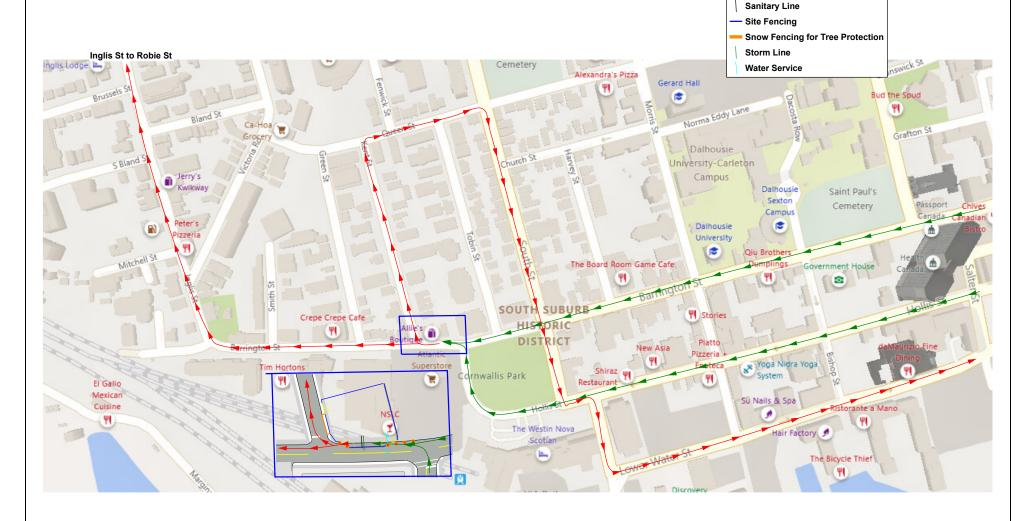
## **Haul Route Plan**

Date: 2022-02-17 Author: Norman Bussmann, TWS, Frontline Traffic Services, 902-817-3364 Project: The Olympic Bldg Contrator: SDMM Contact: Geoff MacLean, 902-789-6374

Comments:

Not to Scale
Haul Route Plan
Inbound via Barrington St or Hollis St

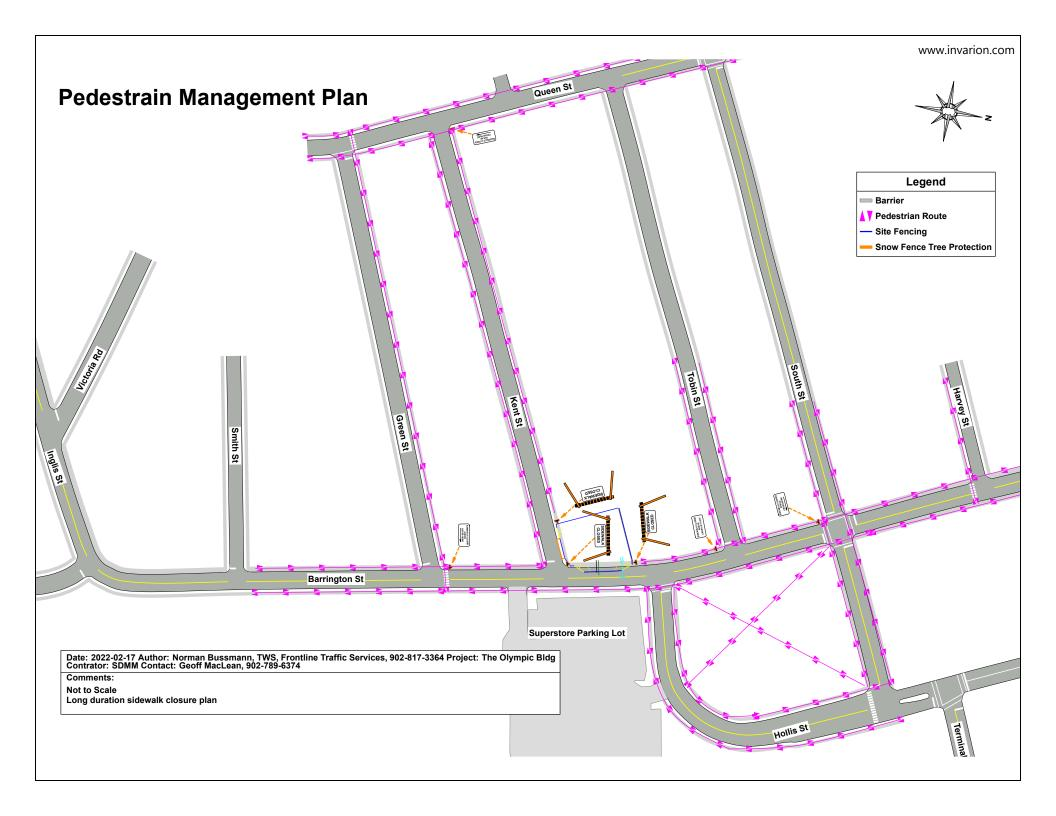
Outbound via Barrington St to Inglis St to Robie St or
Kent St to Queen St to South St to Hollis St to Terminal Rd to Lower Water St





# Appendix D – Pedestrian Management Plan (PMP)

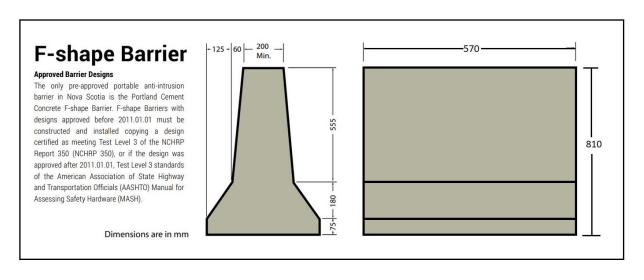
Page | D Job No. 36708

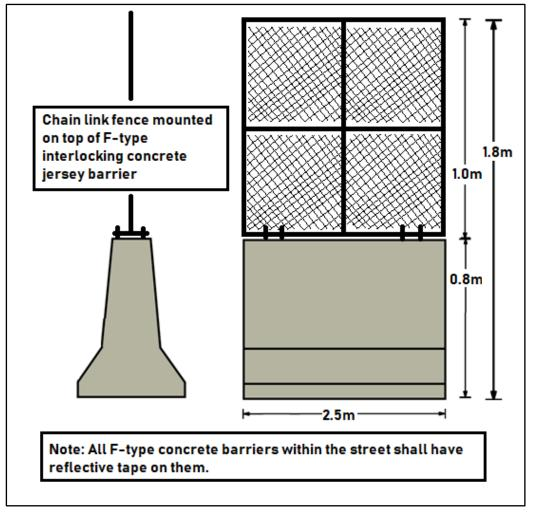


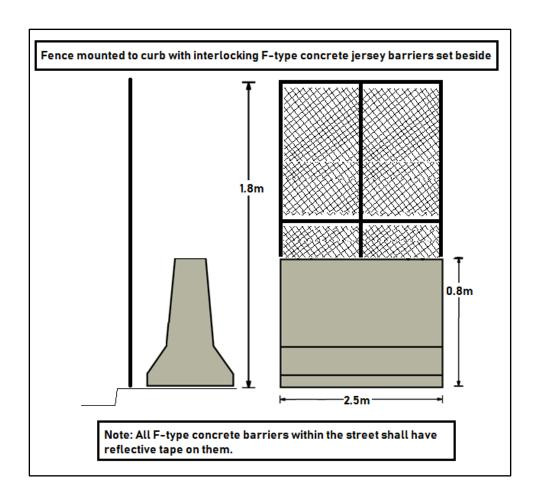


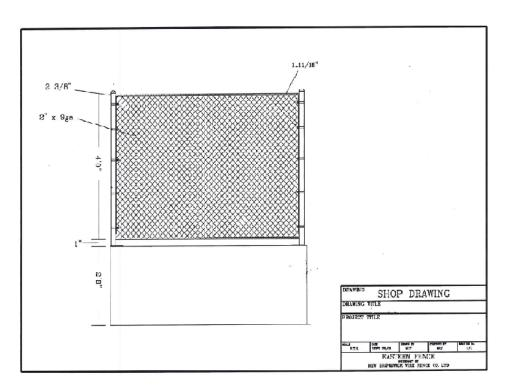
# **Appendix E – Barrier, Fence & Gates Information**

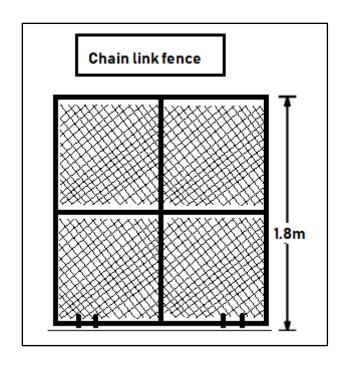
Page | E Job No. 36708

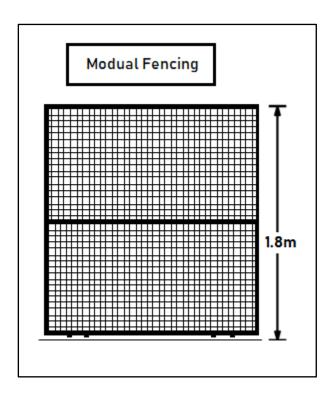


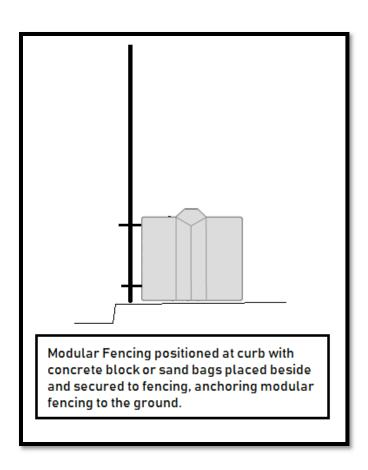


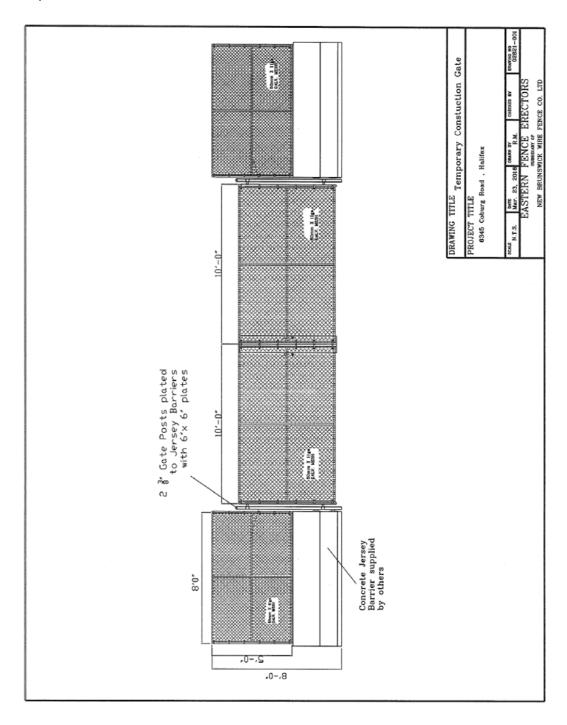














# Appendix F – Hoarding Information

Page | F Job No. 36708

Opaque construction hoarding material shall covering and be adequately secured to the rigid fencing that outlines the encroachment area. This covering shall be continuous such that it prevents passersby or tourist from seeing through the fencing and gates to the active construction site.

UltraMesh® Eclipse® if a 7.96 oz. which is a polyester, black-backed mesh that is used where complete opacity is required.

UltraMesh Eclipse is UV printable for project renderings and is typically used for building and fence graphic wraps. The product is available in widths of 126" and 196".

Product example is shown below with the technical data sheet on the following page.

#### **Tarp Option**







#### Print Banner Option





#### Technical Data Sheet

## UltraMesh® Eclipse®

UltraMesh Eclipse is a 7.96 oz. polyester, black-backed mesh. The material is ideal for applications where complete opacity is required. UltraMesh Eclipse is UV printable and may be used for building wraps and fence graphics. Available in widths of 126 and 196.

#### Material Details

CHARACTERISTICS	TEST METHOD	METRIC	ENGLISH	
Base Fabric	100% PES	1000D×1000D		
Construction		1	2×12	
Total Weight	DIN53352 BS3424 Method5A	270 +/- 20 gsm/m²	7.96 oz/yd <sup>2</sup>	
Width		Up to 500cm		
Tensile Strength	DIN53352 BS3424	Warp 1250 n/5cm Weft 1100 n/5cm	142.75 x 130.19 lb/in	
Tear Strength	DIN53356 BS3424	Warp 235 N Weft 225 N	52.8 x 50.5 lbf	
Air Permeability	GB/T 2410-2008	2649 mm/s		
Light Transmission	GB/T 5453-1997	37%		
Temperature Resistance	DIN53357 BS3425 Method 10	-20°	C :70°C	

#### Applications

	Back-lit	Banner	Billboard	Block-out	Building Wrap	Fence Graphics	Truckside
Applications		•			•	•	

#### Ink Printability

Solvent	Eco Solvent	UV	Latex	Screen Printing	Dye Transfer	Dye Direct

#### Available Sizes

Metric (m)	English (inches)
3.20, 5.00	126 , 196

The information on physical and chemical characteristics is based upon tests believed to be reliable. The values are intended only as a source of information. A legally binding guarantee of specific properties is not to be inferred from our specifications. They are given without guaranty and do not constitute a warranty. A weight variance of +1/-2 is acceptable. The purchaser should independently determine, prior to use, the suitability of this material for his/her specific purpose. (Data represents averages and is not intended for use as a specification.)

ULTRAFLEX

www.ultrafleXX.com updated: 12/2016

Ultraflex Systems Inc.

Ultrafiex Systems Inc.
1578 Sussex Tumpike, Bidg. 4

Randolph, NJ 07869

Unit 1 Hardwick Road Industrial Park
Great Granden Bedfordshire Utraflex Systems Inc.
Utraflex Systems Inc.
Utraflex Europe
Utraflex Europe
1578 Susses Tumpike, Bidg. 4
203 Kelsey Lane, Suite E
Randolph, NJ 07869
Farnpa, FL 33619
P: (973)627-8098
F: (973)627-8098
F: (973)627-8096
F: (973)627-8096
Final: sales@Utraflexx.com
Email: sales@utraflexx.com
Email: sales@utraflexx.com

Azafrán No. 112, Col. Granjas Mésico Del. Istacalco, C.P. 08400, México D.F. Tel: (55)31823632,3182 3608 01 800 822 52 31 Email: sales.mx@ultrafex.com

Av. Patria No. 2804 Loma Bonita Sur. Zapopan, Jalisco CP45086 Mexico Tel: (55)3312-049-857



# **Appendix G – Project Information Board**

Page | G Job No. 36708



August 2023 – December 2024

# PROPOSED OLYMPIC INTEGRATED DEVELOPMENT

8 Levels - 47 Residential Units
Ground Floor Commercial Space
Underground Car & Bicycle Parking
Landscaped Green Roof

Rehabilitated Heritage House with 2 level Rear Building Addition

**Expanded Sidewalk Area** 

Integrated Development in Old South
Suburb

#### **Owner:**

George's Investments Limited 81 Parkland Drive, Suite A14, Halifax, NS, B3S 1H7

24 Hour Emergency Contact: Kosta Karmas - (902) 830-5423

#### **Contractor:**

TBC Excavating 52 Tremont Drive Halifax, NS, B3M 1X9

#### **Contact:**

Trevor Slaunwhite - (902) 471-0998

#### **Traffic Control:**

Frontline Traffic Services 6 Belmont Avenue, P.O. Box 89, Eastern Passage, NS, B3G 1M7

#### **Contact:**

Phil Pruneau - (902) 818-5548

#### **Rodent Control Company:**

Rentokil Pest Control 51 Duke Street, Bedford, Bedford, NS

#### **Contact:**

Main Office - (902) 835-2304



# Appendix H – Project Safety Signage

Page | H Job No. 36708

# NO TRESPASSING

# CONSTRUCTION SITE To reduce risk of injury, • Hard Hat • Safety Shoes MUST be worn on this site.

# RESTRICTED --- AREA ----

# CONSTRUCTION WORK IN PROGRESS



# **Appendix I – Project Signage Specifications**

Page | I Job No. 36708

Signage Specifications: Project Signage shall;

- Be constructed of weatherproof material (corrugated plastic)
- Have high visibility contrasting colours (dark letters on white background)
- Incorporate appropriate font types (mix of upper and lower-case lettering)
- Incorporate appropriate font sizes (16mm 51mm) such that the signage is readable from a distance (16-20m)
- Size of signage will be poster size (600mm x 900mm) or larger; to allow community members to see and read the information from a distance
- Signage may incorporate plastic grommets positioned every 300mm around the perimeter of the signage to ensure a secure signage installation
- Signage will be installed/anchored to project fencing using plastic zip-ties
- Signage will be positioned along the project site as per the encroachment plan
- Signage shall not impede traffic of pedestrian sight lines
- Signage shall be placed on site 10days prior to the start of the noted construction activity to
  ensure the passing public has had adequate time to review, adjust their travel patterns, usage
  of streets and or cab be considered 'informed'.

#### Samples







# Appendix J – Sample Traffic Notification Letter

Page | J Job No. 36708



# Proposed Olympic Integrated Development Multi-Unit Residential Building

#### **DRAFT NOTIFICATION LETTER**

#### TO WHOM IT MAY CONCERN

**Date** 

NOTIFICATION OF TRAFFIC DISRUPTION: Street Name, HALIFAX, NOVA SCOTIA

This is to inform you that the to facilitate operations in association with the Multi-Unit Residential building construction work, traffic disruptions will occur on or about **DATE** with an anticipated duration of approximately **TIME**. The street will be **reduced(?)** to one lane of vehicular traffic during this time.

Should you have any questions or concerns please feel free to contact the below:

CONTACT INFORMATION

General Contractor:

**TBC Excavating** 

52 Tremont

Halifax, NS

**B3M 1X9** 

Phone: (902) 471-0998

Should any questions arise, please feel free to contact the undersigned.

Yours Truly,

Trevor Slaunwhite

**TBC Excavating** 



# **Appendix K – Vehicular and Pedestrian Hazard Assessment**

Page | K Job No. 36708

### Project Date: Location:

	VEHICULAR & PEDESTRIAN HAZARD ASSESSMENT								
No.	Hazard:	Project Phase:	Vehicular Impacts:	Mitigation Methods:	Pedestrian Impacts:	Mitigation Methods:			
			Vehicles may enter project site and fall down excavation.	Place concrete barriers along travel ways. Concrete barriers and existing curbs to prevent vehicle entry.		Place concrete barriers/rigid fencing around entire project site.			
1	L Excavation	Excavation	Vehicle weight may surcharge excavation, causing excavation wall failure.	Close sidewalks & driveways adjacent to project site, moving vehicles farther away from excavation.	Pedestrians may enter project site and fall down excavation.				
2	Rock Blasting	Excavation	Blasted rock projectiles may strike vehicles.	Close sidewalks & driveways adjacent to site, moving vehicles farther away from blasted rock.	Blasted rock projectiles may strike pedestrians.	Install solid plywood hoarding along rigid fence adjacent to blasting zone.			
3	Construction Waste	All Phases	Vehicles may be struck by construction waste.	The contractor shall keep the project site and surrounding areas clean and free of construction debris.	Pedestrians may be struck by construction waste.	The contractor shall keep the project site and surrounding areas clean and free of construction debris.			
4	Vehicular & Pedestrian Activities	All Phases	Drivers and pedestrians may become confused or impatient with construction activities. Pedestrians may walk in unmarked crosswalks or in vehicular travel areas. Drivers may fail to obey traffic signage.	Vehicular and pedestrian signage will be posted prominently around the project site to facilitate pedestrian movement. Notification will be sent prior to all traffic interruptions.	Drivers and pedestrians may become confused or impatient with construction activities. Pedestrians may walk in unmarked crosswalks or in vehicular travel areas. Drivers may fail to obey traffic signage.	Vehicular and pedestrian signage will be posted prominently around the project site to facilitate pedestrian movement. Notification will be sent prior to all traffic interruptions.			
5	Heavy Machinery Operation	All Phases	Heavy machinery or vehicles may break down or overturn, damaging other vehicles.	The contractor shall maintain safe distances between vehicles and heavy machinery on-site.Concrete barriers will be installed to separate construction vehicles from public traffic.	Heavy machinery or vehicles may break down or overturn, injuring pedestrians.	The contractor shall maintain safe distances between pedestrians, vehicles, and heavy machinery. Rigid fences will be installed to separate construction vehicles from pedestrians.			
3	rieavy Macililery Operation	, iii i noses	Heavy machinery or vehicles may overturn due to uneven terrain, damaging other vehicles.	The contractor shall maintain safe distances between vehicles and heavy machinery on-site and ensure travel routes are kept flat.	Heavy machinery or vehicles may overturn due to uneven terrain, injuring pedestrians. Pedestrians may walk on uneven terrain causing them to twist their ankles or fall.	The contractor shall maintain safe distances between pedestrians, vehicles, and heavy machinery and ensure travel routes are kept flat.			
6	Construction Signage	All Phases	Construction signage may strike vehicular traffic.	Construction signage will be securely fixed to existing poles, temporary concrete sign bases, or rigid fences.		Signage will be angled in line with pedestrian routes and/or be placed at heights such that they do not pose a risk to pedestrians.			
					Construction signage may strike pedestrians.	Construction signage will be securely fixed to existing poles, temporary concrete sign bases, or rigid fences.			
7	Dangerous Materials	All Phases	Flammable, explosive, & hot materials may damage vehicles if not properly maintained & stored.	The contractor will use and store dangerous materials properly as per manufacturers' specifications.	Flammable, explosive, & hot materials may injure pedestrians if not properly maintained & stored.	The contractor will use and store dangerous materials properly as per manufacturers' specifications.			
8	Hoisting Operations	Superstructure	Precast concrete panels and other items hoisted may fall from heights and damage vehicles.	Proper hoisting and lifting techniques will be used to ensure that materials do not fall from heights. F-Type concrete barriers will be installed such that loads are never suspended above the public realm.	•	Proper hoisting and lifting techniques will be used to ensure that materials do not fall from heights. Pedestrians will be moved to opposite sides of street from the project site or onto temporary sidewalks such that loads are never suspended above the public realm.			
9	Reinstatement of Public Infrastructure & Service Installation	Superstructure	Heavy equipment and hot concrete used during public infrastructure reinstatement and service installation may cause damage to vehicles.	The contractor shall maintain safe distances between vehicles and heavy machinery on-site. Concrete barriers will be installed to separate construction vehicles from public traffic during public infrastructure reinstatement and service installation.	Heavy equipment and hot concrete used during public infrastructure reinstatement may injure pedestrians.	The contractor shall maintain safe distances between pedestrians, vehicles, and heavy machinery.			
10	Fallen debris	Superstructure		F-Type concrete barriers will be installed such that a safe distance is maintained between the building envelope and vehicular traffic.	Debris may fall from upper stories of the new building injuring pedestrians.	Construction of upper building levels will be set back from the property line/rigid fencing, this separating pedestrians from potential fallen debris.			



# **Appendix L – Community Consultation Records**

Page | L Job No. 36708

## **COMMUNITY CONSULTATION MAP OVERVIEW**

## **Project – The Olympic Integrated Development**



# **Notification Letter**

Date: \*\*\*\*\*\*

George's Investments Limited – Building Construction Information Meeting

Dear Neighbour,

As you may be aware, we are planning a building addition and apartment building construction project located at 1138-1150 Barrington Street, Halifax on the corner of Barrington and Kent Streets.

If you are interested in receiving more information about our construction plans, practices, schedule and to go over any questions you may have regarding construction of our new project please contact us to discuss. We would be happy to meet with you to discuss.

Thank you.

Kosta Karmas

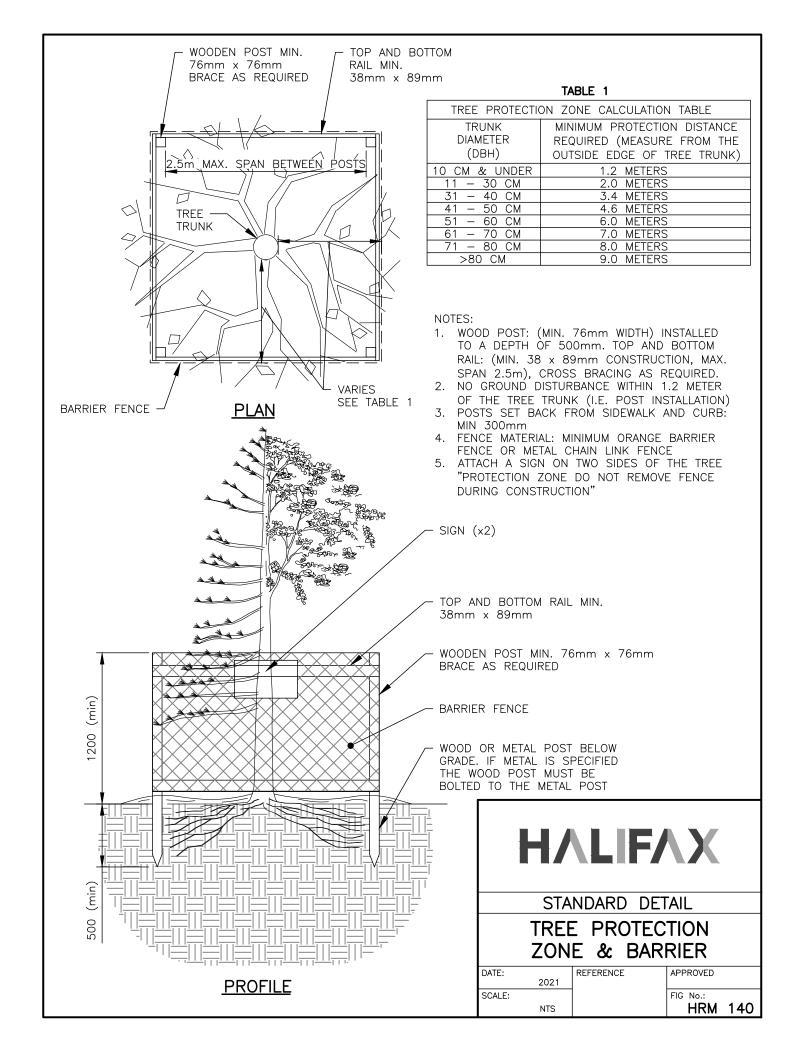
Cell: (902) 830-5423

Email: kostandenos@hotmail.com



# Appendix M – HRM Tree Detail

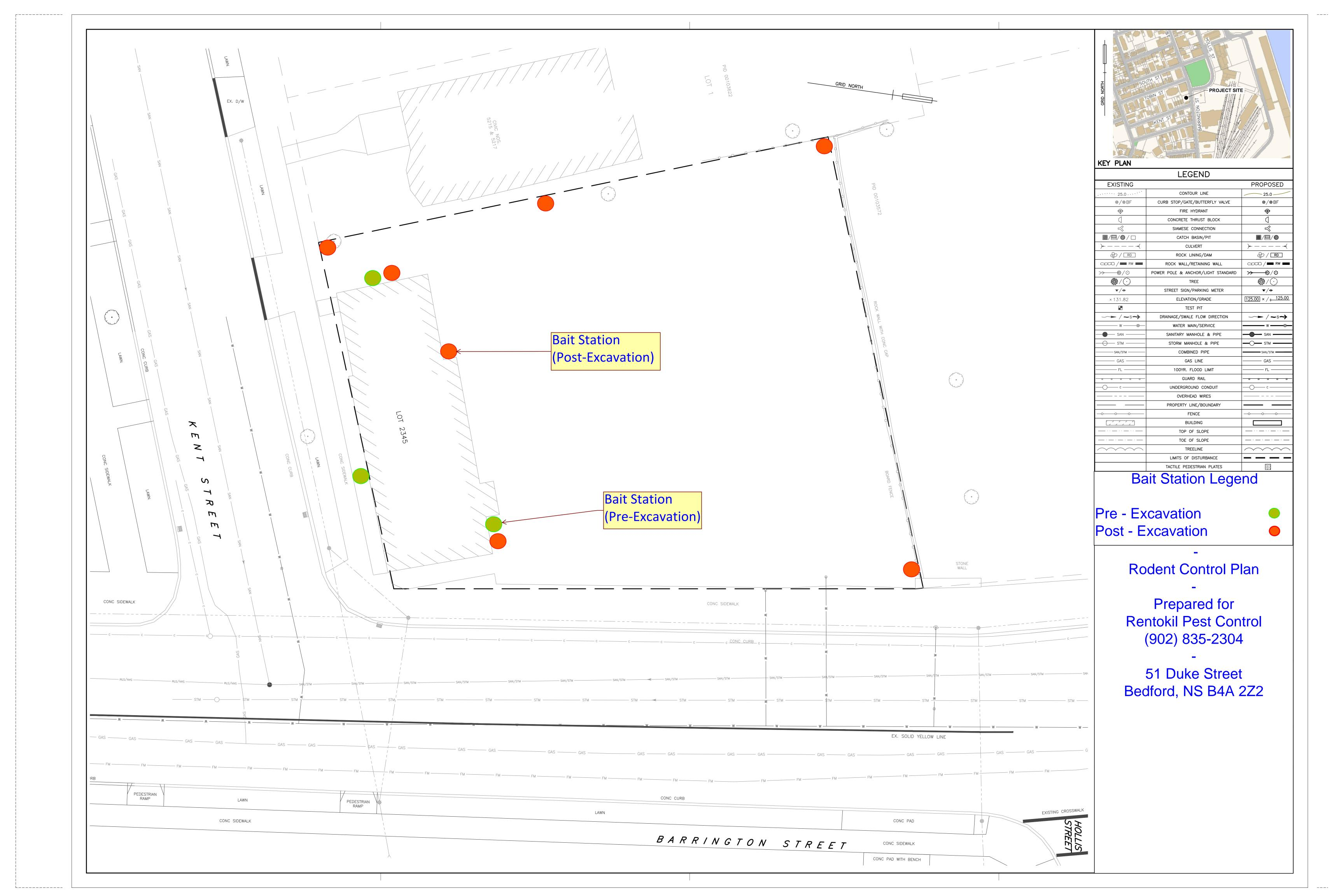
Page | M Job No. 36708





# Appendix N – Rodent Control Plan

Page | N Job No. 36708





# THE MOST ADVANCED LOW-PROFILE BAIT STATION







#### **PRODUCT FEATURES:**

- ▶ Single locking mechanism for quick servicing
- ▶ Removable tray for easy cleaning
- ▶ Locking bait rods won't fall out during cleaning
- Dog & child tamper-resistant
- Can hold:

4 - 1 oz. bait BLOX on 4 vertical rods

T-Rex<sup>™</sup> rat trap or Mini-Rex<sup>™</sup> mouse trap

▶ Compatible with Sidekick® Load-N-Lock™ system





More Than Meets The Eye

Madison, Wisconsin 53704 USA | Ph: (608) 241-0202 | Fax: (608) 241-9631

www.belllabs.com

# ALL-WEATHER BLOX TM









# **KILLS RATS, MICE & MEADOW VOLES\***

Kills Warfarin Resistant Norway Rats

KEEP OUT OF REACH OF CHILDREN CAUTION

See back panels for First Aid and additional precautionary statements.

ACTIVE INGREDIENT:

 Bromadiolone (CAS #28772-56-7):
 0.005%

 OTHER INGREDIENTS†:
 99.995%

 †Contains Denatonium Benzoate
 TOTAL
 100.000%

\*Not permitted for use against the following species in California: Cotton rat, Eastern harvest mouse, Golden mouse, Polynesian rat. Meadow vole, White-throated woodrat, Southern plains woodrat, and Mexican woodrat.

#### FIRST AID

#### HAVE LABEL WITH YOU WHEN OBTAINING TREATMENT ADVICE

#### IF SWALLOWED:

- Call a poison control center, doctor, or 1-877-854-2494, or 1-800-858-7378\*\* immediately for treatment advice.
- Have person sip a glass of water if able to swallow.
- Do not induce vomiting unless told to do so by the poison control center or doctor.

#### IF ON SKIN OR CLOTHING:

- Take off contaminated clothing. Rinse skin immediately with plenty of water for 15-20 minutes.
- Call a poison control center or doctor for treatment advice.

- Hold eye open and rinse slowly and gently with water for 15–20 minutes.
- Remove contact lenses, if present, after the first 5 minutes, then continue rinsing eye.
- Call a poison control center, doctor, or 1-877-854-2494 immediately for treatment advice.
- Also call this number for information on health concerns and pesticide incidents.

#### NOTE TO PHYSICIAN

If swallowed or absorbed through the skin, this material may reduce the clotting ability of the blood and cause bleeding. If ingested, administer Vitamin K<sub>1</sub> intramuscularly or orally. Repeat as necessary based on monitoring of prothrombin times.

#### TREATMENT FOR PET POISONING

If animal eats bait, call veterinarian at once.

#### NOTE TO VETERINARIAN

Anticoagulant Bromadiolone: For animals ingesting bait and/or showing poisoning signs (bleeding or elevated prothrombin times), give Vitamin K1. If needed, check prothrombin times every 3 days until values return to normal (up to 30 days). In severe cases, blood transfusions may be needed.

#### DIRECTIONS FOR USE

It is a violation of Federal law to use this product in a manner inconsistent with its labeling.

READ THIS LABEL: Read this entire label and follow all use directions and use precautions. Use only for sites, pests, and application methods described on this label.

IMPORTANT: Do not expose children, pets, or nontarget animals to rodenticides. To help to prevent exposure:

- 1. Store unused product out of reach of children and pets.
- 2. Apply bait in locations out of reach of children, pets, domestic animals and nontarget wildlife, or in tamper-resistant bait stations. These stations must be resistant to destruction by dogs and by children under six years of age, and must be used in a manner that prevents such children from reaching into bait compartments and obtaining bait. If bait can be shaken from bait stations when they are lifted, units must be secured or otherwise immobilized. Stronger bait stations are needed in areas open to hoofed livestock, raccoons, bears, or other potentially destructive animals, or in areas prone to vandalism.
- 3. Dispose of product container and unused, spoiled, or unconsumed bait as specified on this label.

Bait stations are mandatory for outdoor, above-ground use. Tamper-resistant bait stations must be used wherever children, pets, non-target mammals, or birds may have access to the bait placement location.

USE RESTRICTIONS: This product may only be used to control the following rodent pests in and around man-made structures: House mouse (Mus musculus), Norway rat (Rattus norvegicus), Roof rat (Rattus rattus), Cotton mouse (Peromyscus gossypinus), Cotton rat\* (Sigmodon hispidus), Deer mouse (Peromyscus maniculatus), Eastern harvest mouse\* (Reithrodontomys humuli), Golden mouse\* (Ochrotomys nuttalli), Polynesian rat\* (Rattus exulans), Meadow vole\* (Microtus pennsylvanicus), White-footed mouse (Peromyscus leucopus), White-throated woodrat\* (Neotoma albigula), Southern plains woodrat\* (Neotoma micropus), and Mexican woodrat\* (Neotoma mexicana). This product must be used in and within 100 feet of man-made structures constructed in a manner so as to be vulnerable to commensal rodent invasions and/or to harboring or attracting rodent infestations. Examples of such structures include homes and other permanent or temporary residences, food processing facilities, industrial and commercial buildings, trash receptacles, agricultural and public buildings, transport vehicles (ships, trains, aircraft), docks and port or terminal buildings and related structures around and associated with these sites. Fence and perimeter baiting, beyond 100 feet from a structure as defined above, is prohibited. This product must not be applied directly to food or feed crops.



#### **KILLS RATS, MICE, AND MEADOW VOLES\***

#### **Kills Warfarin Resistant Norway Rats**

Norway rats, roof rats, and house mice may consume a lethal dose in one night's feeding with first dead rodents appearing four or five days after feeding begins.

ACTIVE INGREDIENT:

Bromadiolone (CAS #28772-56-7): . . . . . . . 0.005% 

#### KEEP OUT OF REACH OF CHILDREN CAUTION

See side panels for First Aid and additional precautionary statements.

#### STORAGE AND DISPOSAL

Do not contaminate water, food or feed by storage or disposal.

Pesticide Storage: Store only in original container in a cool, dry place inaccessible to children and pets. Keep containers closed and away from other chemicals.

Pesticide Disposal: Wastes resulting from the use of this product may be placed in trash or delivered to an approved waste disposal facility.

Container Handling: Nonrefillable container. Do not reuse or refill this container. [Plastic:] Offer for recycling or reconditioning; or puncture and dispose of in a sanitary landfill; or by incineration. In most states, burning is

WARRANTY: To the extent consistent with applicable law, seller makes no warranty, expressed or implied concerning the use of this product other than indicated on the label. Buyer assumes all risk of use and/or handling of this material when such use and/or handling is contrary to label instructions.

#### NET WEIGHT: 18 lbs (8.2 kg)

EPA REG. NO. 12455-79 EPA EST. NO. 12455-WI-1

> Manufactured by 3699 Kinsman Blvd. Madison WI 53704 U.S.A. www.belllabs.com

DIRECTIONS FOR USE (Continued from other panel)

Burrow baiting with Contrac All-Weather Blox is prohibited.

Do not place near or inside ventilation duct openings. Do not contaminate water, food, feedstuffs, food or feed handling equipment, or milk or meat handling equipment or surfaces that come into direct contact with food. When used in USDA inspected facilities, this product must be applied in tamper-resistant bait stations. Do not broadcast bait. Do not use this product in sewers

Do not sell this product in individual containers holding less than 16 pounds of bait.

SELECTION OF TREATMENT AREAS: Determine areas where rats, mice, or meadow voles\* will most likely find and consume the bait. Generally, these areas are along walls, by gnawed openings, in corners and concealed places, between floors and walls, or in locations where rats, mice, or meadow voles\*, or their signs have been seen. Protect bait from rain and snow. Remove as much alternative food as possible.

#### APPLICATION DIRECTIONS:

RATS: Place 3 to 16 bait blocks (at intervals of 15 to 30 feet) per placement in infested areas. Maintain an uninterrupted supply of fresh bait for at least 10 days or until signs of rat activity cease

MICE AND MEADOW VOLES\*: Place 1 block per placement. Space placements at 8- to 12-foot intervals in infested areas. Two blocks may be needed at points of very high activity. Maintain


an uninterrupted supply of fresh bait for at least 15 days or until signs of mouse or meadow vole\* activity cease.

FOLLOW-UP: Replace contaminated or spoiled bait immediately. Wearing gloves, collect and dispose of all dead, exposed animals and leftover bait. To prevent reinfestation, limit sources of rodent food, water, and harborage as much as possible. If reinfestation does occur, repeat treatment. Where a continuous source of infestation is present, establish permanent bait stations and replenish as needed.

#### PRECAUTIONARY STATEMENTS HAZARDS TO HUMANS AND DOMESTIC ANIMALS

CAUTION: Harmful if swallowed or absorbed through the skin. Keep away from children, domestic animals and pets. Do not get in eyes, on

All handlers (including applicators) must wear: shoes plus socks, and waterproof gloves. Any person who retrieves carcasses or unused bait following application of this product must wear gloves.



#### **User Safety Requirements**

Follow manufacturer's instruction for cleaning/maintaining PPE. If no such instructions for washables, use detergent and hot water. Keep and wash PPE separately from other laundry. Remove PPE immediately after handling this product. Wash the outside of gloves before removing. As soon as possible, wash hands thoroughly after applying bait and before eating, drinking, chewing gum, using tobacco or using the toilet and change into clean clothing

#### ENVIRONMENTAL HAZARDS

This product is extremely toxic to fish, birds and other wildlife. Dogs and predatory and scavenging mammals and birds might be poisoned if they feed upon animals that have eaten this bait. Do not apply this product directly to water or to areas where surface water is present or to intertidal areas below the mean high water mark. Runoff also may be hazardous to aquatic organisms in water adjacent to treated areas. Do not contaminate water when disposing of equipment wash water or rinsate.

\*Not permitted for use against the following species in California: Cotton rat, Eastern harvest mouse, Golden mouse, Polynesian rat, Meadow vole, White-throated woodrat, Southern plains woodrat, and Mexican woodrat.

587CB-9 MADE IN USA Product Code: CB4051 090415/09-15



# DETEX®BLOX with LUMITRACK

SAFETY DATA SHEET

**ACCORDING TO REGULATION: OSHA** Hazard Communication Standard 29 CFR 1910.1200

**DATE OF ISSUE:** January 2016

PREPARED BY:

CAR

#### SECTION 1. PRODUCT AND COMPANY IDENTIFICATION

Product Identifier: DETEX® BLOX with LUMITRACK

**EPA Registration Number: NA** 

Relevant identified uses of the substance or mixture and uses advised against

Relevant identified uses: Activity Monitoring - Ready to use Uses advised against: Use only for the purpose described above

#### MANUFACTURER/SUPPLIER:

Bell Laboratories, Inc. 3699 Kinsman Blvd. Madison, WI 53704, USA Email: sds@belllabs.com Phone: 608-241-0202

Medical or Vet Emergency: 877-854-2494 or 952-852-4636 Spill or Transportation Emergency: 800-424-9300 (CHEMTREC)

#### **SECTION 2. HAZARDS IDENTIFICATION**

Classification according to Regulation OSHA 1910.1200(d): Not classified

Signal Word: None

See Section 15 for information on FIFRA applicable safety, health, and environmental classifications.

#### SECTION 3. COMPOSITION/INFORMATION ON INGREDIENTS

Component	CAS No.	% By weight
Inert and Non-Hazardous Ingredients	Proprietary	100.00%
(Unlisted components are non-hazardous)		

#### **SECTION 4. FIRST AID MEASURES**

Description of first aid measures

**Ingestion:** Non-Toxic **Inhalation:** Not applicable. Eve contact: Non-Toxic Skin contact: Non-Toxic

Most important symptoms and effects, both acute and delayed

Non-Toxic

Advice to physician: Non-Toxic Advice to Veterinarian: Non-Toxic

#### **SECTION 5. FIRE-FIGHTING MEASURES**

#### **Extinguishing media**

Suitable Extinguishing Media: water, foam or inert gas.

Unsuitable Extinguishing Media: None known.

Special hazards arising from the mixture: High temperature decomposition or burning in air can result in the formation of toxic gases,

which may include carbon monoxide.

Advice for firefighters: Wear protective clothing and self-contained breathing apparatus.

#### SECTION 6. ACCIDENTAL RELEASE MEASURES

Personal precautions, protective equipment and emergency procedures: None. Non-Toxic

**Environmental precautions:** None. Non-Toxic

Methods and materials for containment and cleaning up

For Containment: None. Non-Toxic For Cleaning Up: None. Non-Toxic

Reference to other sections: Refer to Sections 7, 8 & 13 for further details of personal precautions, personal protective equipment and

disposal considerations.

Trade Name: Detex Blox with Lumitrack Date Created: January 2016 Supplier: Bell Laboratories, Inc.

Page 1 of 3

#### **SECTION 7. HANDLING AND STORAGE**

Precautions for safe handling: Do not use near heat sources, open flame, or hot surfaces. Non-Toxic.

Conditions for safe storage, including any incompatibilities: None. Non-Toxic

#### SECTION 8. EXPOSURE CONTROLS/PERSONAL PROTECTION

#### **Established Limits**

Component	OSHA	ACGIH	Other Limits	
None	Not Established	Not Established	Not Established	

**Appropriate Engineering Controls:** None. Non-Toxic Occupational exposure limits: None. Non-Toxic

**Personal Protective Equipment:** Respiratory protection: Not required **Eve protection:** Not required

Skin protection: None. Non-Toxic

Hygiene recommendations: None. Non-Toxic

#### SECTION 9. PHYSICAL AND CHEMICAL PROPERTIES

Information on basic physical and chemical properties

Appearance/Color: Tan wax block Odor: Sweet grain-like

**Odor Threshold:** Not applicable, odor not associated with a hazardous material.

Not applicable, is not dispersible with water. pH:

**Melting point:** Not applicable Not applicable **Boiling point:** 

Flash point: Not applicable, does not contain components classified as flammable.

**Evaporation rate:** Not applicable, is a solid. Flammability: Not applicable, is a solid.

Upper/lower flammability or explosive limits: Not applicable, does not contain components classified as flammable or explosive.

**Vapor Pressure:** Not applicable

Vapor Density: Not applicable, is a solid 1.13 g/mL @ 20°C **Relative Density:** Solubility (water): Not water soluble **Solubility (solvents):** Not applicable Partition coefficient: n-octanol/water: Not applicable

**Auto-ignition temperature:** Not applicable, does not contain components classified as flammable.

**Decomposition temperature:** Not applicable

Viscosity: Not applicable, is not a liquid.

#### **SECTION 10. STABILITY AND REACTIVITY**

Reactivity: Not Applicable

Chemical stability: Not Applicable

Possibility of hazardous reactions: Refer to Hazardous decomposition products **Conditions to avoid:** Avoid extreme temperatures (below 0°C or above 40°C).

**Incompatible materials**: Not Applicable

Hazardous decomposition products: Not Applicable

#### SECTION 11. TOXICOLOGICAL INFORMATION

**Information on toxicological effects** 

**Acute Toxicity** 

LD50, oral (ingestion): Not Toxic LD50, dermal (skin contact): Not Toxic

LC50, inhalation: Not Toxic Skin corrosion/irritation: Not Toxic Serious eye damage/Irritation: Not Toxic. Respiratory or skin sensitization: Not Toxic

Germ cell mutagenicity: Not Toxic

Carcinogenicity: Not Toxic

Trade Name: Detex Blox with Lumitrack Date Created: January 2016 Supplier: Bell Laboratories, Inc.

Page 2 of 3

Components	NTP	IARC	OSHA
None	NA	NA	NA

Reproductive Toxicity: Not Toxic Aspiration Hazard: Not Toxic Target Organ Effects: Not Toxic

#### SECTION 12. ECOLOGICAL INFORMATION

**Ecotoxicity Effects:** Not Toxic

**Persistence and degradability:** Not Toxic **Bioaccumulative potential:** Not Toxic

Mobility in Soil: Not Toxic. Other adverse effects: None.

#### SECTION 13. DISPOSAL CONSIDERATIONS

**Disposal:** Wastes resulting from the use of this product may be placed in trash, on-site, or at an approved waste disposal facility. Dispose of all wastes in accordance with all Federal, state and local regulations.

#### **SECTION 14. TRANSPORT INFORMATION**

**UN number:** Not regulated

**UN proper shipping name:** Not regulated **Transport hazard class(es):** Not regulated

Packing group: Not regulated Environmental Hazards

**DOT Road/Rail:** Not considered hazardous for transportation via road/rail. **DOT Maritime:** Not considered hazardous for transportation by vessel.

**DOT Air:** Not considered hazardous for transportation by air.

Freight Classification: LTL Class 60

Transport in bulk according to Annex II of MARPOL 73/78 and the IBC code: Not applicable

Special precautions for user: None

#### **SECTION 15. REGULATORY INFORMATION**

Safety, health and environmental regulations/legislation specific for the substance or mixture: Not applicable

Signal Word: None

**Precautionary Statements:** None

**Potential Health Effects:** 

**Eye Contact:** May cause irritation **Skin Contact:** Non-irritating to the skin **Ingestion:** Not harmful if swallowed

TSCA: All components are listed on the TSCA Inventory or are not subject to TSCA requirements

CERCLA/SARA 313: Not Toxic CERCLA/SARA 302: Not Toxic

#### SECTION 16. OTHER INFORMATION

For additional information, please contact the manufacturer noted in Section 1.

NFPA	Health: 0 (Not Toxic)	Flammability: 1 (slight)	Reactivity: 0 (stable)	Specific Hazard: None
HMIS	Health: 0 (Not Toxic)	Flammability: 1 (slight)	Reactivity: 0 (minimal)	Protective Equipment: None

**Disclaimer:** The information provided in this Safety Data Sheet has been obtained from sources believed to be reliable. Bell Laboratories, Inc. provides no warranties; either expressed or implied, and assumes no responsibility for the accuracy or completeness of the data contained herein. This information is offered for your consideration and investigation. The user is responsible to ensure that they have all current data, including the approved product label, relevant to their particular use.

Trade Name: Detex Blox with Lumitrack
Supplier: Bell Laboratories, Inc.

Date Created: January 2016
Page 3 of 3



# Appendix O – CMP's TCP & PMP Inspection Records

Page | O Job No. 36708

Project:		Locati	on:			Phase:	Date:	Inspector:		
		C	ONSTE	RUCTIO	N MAN	AGEMENT PLAN - INSPECT				
CMP Element	Set-u	ıp per	PMP?	Condition?		? Conditi		Action Required	Action Completed	Comments
Civir Element	Yes	No	N/A	Good	Bad	Action Required	Action Completed	Comments		
	-									
	-									
	+									
	_									
	_									



# **Appendix P – Concrete Delivery Schematic**

Page | P Job No. 36708

